G URE



CITY OF ZAGREB

CITY OFFICE FOR ECONOMY, ENVIRONMENTAL SUSTAINABILITY AND STRATEGIC PLANNING

Publisher

CITY OF ZAGREB
City Office for Economy, Environmental
Sustainability and Strategic Planning
Sector for Strategic Information and Research
Department of Statistical and Analytical Affairs

For the publisher

Tatjana Operta, Head of Office

Editors

Darko Šiško Vesna Polančec

Prepared by

Matea Janeković, Marijana Kožul, Snježana Nevistić, Željka Bešlić, Nikolina Krndelj, Ružica Šaravanja, Ivica Pongrac, Martina Šola, Maja Palčić, Kristina Mudronja

Layout, illustrations and prepress

Benussi & the Fish j. d. o. o., Zagreb

Cartographic maps

Kristina Mudronja

Language editing

Signum jezici d.o.o. Zagreb

Print run

1500 copies

Press

Tiskara Zelina d. d.

Address of the Editorial Board

City Office for the Economy, Environmental Sustainability and Strategic Planning Department of Statistical and Analytical Affairs Sv. Ćirila i Metoda 5, Zagreb T: 01/6101-950 E: statistika@zagreb.hr www.zagreb.hr/statistika/30

ISSN 2670-9295

Zagreb, January 2022

When downloading and publishing the data contained herein, please indicate the source as follows: Zagreb in Figures 2021, or abbreviated: the "ZIF 2021".

ZAGREB IN FIGURES 2021

Dear citizens of Zagreb! Dear visitors!

You are presented with the fourth edition of the statistical publication which provides data and facts about our city in an interesting and reader-friendly way.

Its aim is to provide users with interesting and concise data in a comprehensive way through innovative illustrations and graphical presentations. The publication contains selected key indicators and historical facts about the City of Zagreb and offers an insight into the current situation and developments with regard to the population and society, economy, environment and natural resources. It contains the following seven chapters: Population, Geographical and Climate Data, Culture and Entertainment, Education, Economy, Transport, Politics and Public Administration, as well as an overview of the history of the City of Zagreb.

The indicators in the publication mostly refer to statistical data for 2020, which was very challenging for all of us due to the COVID-19 pandemic and which brought changes in our living and working habits which also reflected on statistical indicators.

Due to the implementation of epidemiological measures in 2020, the number of tourist overnight stays decreased by 70.4% compared to 2019, which is also a consequence of the 73.1% decrease in the number of passengers at Franjo Tuđman International Airport compared to 2019. Due to the closing of cultural institutions in 2020, the number of visitors decreased and the number of theatregoers decreased by 41.5% compared to 2019.

However, Zagreb is recognized as a city comfortable to live in and, in the last decade, its population has grown by approximately 21 thousand, so it has around 809 thousand inhabitants. The population is growing at a moderate pace, primarily due to positive migration trends. On average, the City of Zagreb has 39 immigrants and 22 live births per day. The most common names of children born in 2020 were Mia and Luka. The number of students attending secondary school has increased, and the city's vibrancy is increased by more than 75,000 students enrolled in our universities.

Regardless of these times of crisis, I believe that Zagreb will continue to develop as an attractive destination for life, business and entertainment, and that this publication will be interesting and useful for you both in professional and everyday life.

Tatjana Operta, LLM

Head of the City Office for Economy, Environmental Sustainability and Strategic Planning

 $\rm km^2$

square kilometer

ABBREVATIONS

°C	degree Celsius	m	meter
CBS	Croatian Bureau	m²	square meter
	of Statistics	mln	million
CEFTA	Central European Free Trade	mm	milimeter
	Agreement	MUP	Ministry of the Interior
СО	City Office	MZLZ	Zagreb International
COEESSP	City Office for		Airport
	Economy, Environmental	NSK	National and
	Sustainability and	NSK	National and University
	Strategic Planning		Library in Zagreb
d. o. o.	limited liability	OPEC	Organization of the
	company (LLC)		Petroleum Exporting Countries
d.d.	joint stock company		Countries
DHMZ	Croatian	PMF	Faculty of Science
	Meteorological	ppl/ha	people per hectare
	and Hydrological Service	ppi/iiu	people per neotare
	OCI VICC	r	radius
EFTA	European Free		
21 12	Trade Association	SRC	sports and recreation
EU	European Union		center
FER	Faculty of Electrical	thsnd	thousand
	Engineering and Computing	TVZ	Zagreb University of
	Computing		Applied Sciences
GDP	gross domestic	1104	Heiter I Otester e f
OD!	product	USA	United States of America
GZ	City of Zagreb		
		ZET	Zagreb Electric Tram
ha	hectare	ZH	Zagreb Holding
HV	Croatian water	Z00	Zagreb Zoo
	management company		3
HZZ	Croatian Employment	SYMBOLS	
	Service		
HŽPP	Croatian Railways	%	percentage
	Passenger Transport	1)	footnote mark
		<	less than
km	kilometer	≤	less than or equal to

more than or equal to

CONTENTS

GEOGRAPHICAL AND CLIMATE DATA	6
POPULATION	10
CULTURE AND ENTERTAINMENT	16
EDUCATION	18
ECONOMY	20
TRANSPORT	24
POLITICS AND PUBLIC ADMINISTRATION	26

GEOGRAPHICAL AND CLIMATE DATA

HEIGHT ABOVE SEA LEVEL



1035 m

158 m

122 m Zrinjevac

SOURCE: PMF, Department of Geography



SMALLEST CITY DISTRICT

Donji Grad 301.6 ha

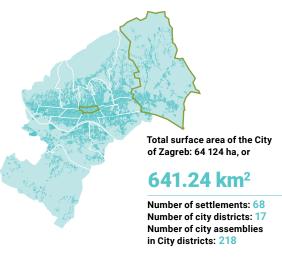
4.7% of the total population of the City of Zagreb lives on an area of 0.5% of the City's total surface area.



LARGEST CITY DISTRICT

Sesvete 16 524.5 ha

8.9% of the total population of the City of Zagreb lives on an area of 25.8% of the City's total surface area.



SOURCE: CO for Cadastre and Geodetic activities;

DATA PROCESSED BY: COEESSP, Department for Spatial Information and Research

NATURAL ASSETS, 2020



Nature park Medvednica

8 438,12 ha

(total surface area 17 936 ha)

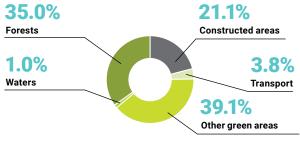
- 7 special nature reserves of forest vegetation within Medvednica Nature Park
 - 773.12 ha
- Maksimir Park 356.21 ha
- 3 distinctive landscapes 823.56 ha



Sava River 29 km (total length 945 km)

SOURCE: HV, the Ministry of Economy and Sustainable Development

EXISTING LAND USE, 2018



GREEN AREAS, 2018



City of Zagreb



Brezovica Largest share in

green areas on the total surface area of the city district



Trešnjevka -

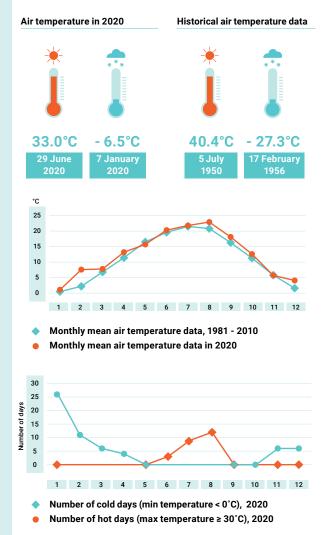
Smallest share in green areas on the total surface area of the city district

SOURCE: Urban Atlas, 2018;

DATA PROCESSED BY: COEESSP, Department for Spatial Information and Research

AIR TEMPERATURE¹⁾

The highest average monthly air temperature in 2020 was in August and it equaled 22.9°C.



SOURCE: DHMZ; DATA PROCESSED BY: COEESSP, Department of Statistical and Analytical Affairs

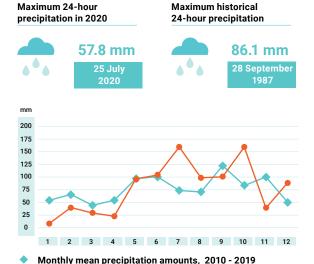
¹⁾ Data according to the measuring of the Meteorological and Aeorological Observatory Zagreb-Maksimir.

CLIMATE¹⁾



- Average monthly precipitation, mm, 2020
- Absolute minimum air temperature, 2020
- Absolute maximum air temperature, 2020

PRECIPITATION1)



SOURCE: DHMZ; DATA PROCESSED BY: COEESSP, Department of Statistical and Analytical Affairs

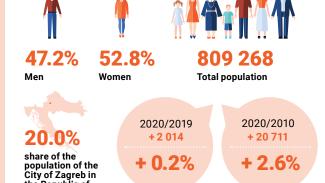
Precipitation amounts by months in 2020

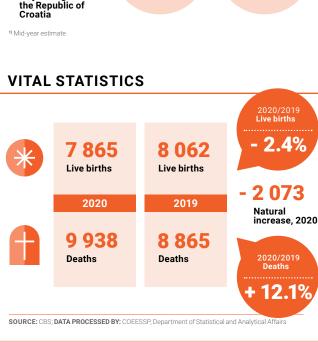
¹⁾ Data according to the measuring of the Meteorological and Aeorological Observatory Zagreb-Maksimir.

POPULATION

In mid-2020, Zagreb had a population of over 809 thousand, or one fifth of the total population of the Republic of Croatia.

WHO LIVED IN ZAGREB IN 2020?1)





MARRIAGES, 2020



2 861

2020

Marriages

2020/2019



1 145Divorces



WHAT HAPPENED DAILY ON AVERAGE IN THE CITY OF ZAGREB IN 2020?



38.8 Immigrants



34.4 Emigrants



21.5 Live births



7.8
Marriages



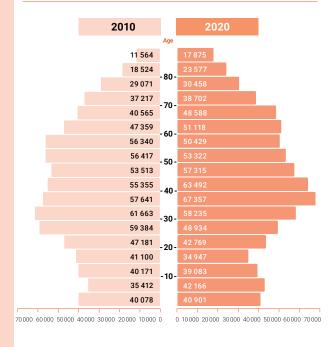
27.2Deaths



3.1 Divorces

AGE STRUCTURE

Population of the City of Zagreb, by age, 2010 and 2020



Average age of men, 2020

expectancy of men, 2020

Average age of women, 2020

expectancy of women, 2020



<15 years (of total population, 2020)

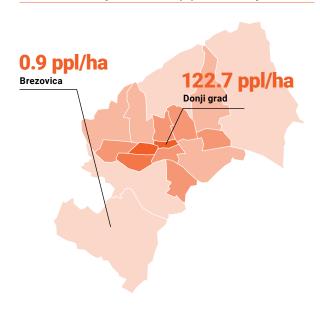


65+ years (of total population, 2020)

SOURCE: CBS, DATA PROCESSED BY: COEESSP, Department of Statistical and Analytical Affairs

POPULATION DENSITY, 2011 CENSUS

Districts with the highest and lowest population density



City of Zagreb 12.3 ppl/ha

Total population per km² in 2011

- up to 1000
- 1000-3000
- 9 3000-6000
- 6000-9000
- over 9 000


27 m²

Average floor surface of occupied permanent dwellings per person (2011) 2.63

Average number of persons per dwelling (2011)




APARTMENTS ACCORDING TO THE NUMBER OF BEDROOMS, 2020



SOURCE: CBS; DATA PROCESSED BY: COEESSP, Department of Statistical and Analytical Affairs

MIGRATIONS, 2020



SOURCE: CBS, DATA PROCESSED BY: COEESSP, Department of Statistical and Analytical Affairs

POPULATION IN EUROPEAN CITIES

	2020	2020/2010
Vienna	1 911 191	+ 13.1%
Budapest	1 750 216	+ 1.7%
Prague	1 324 277	+ 6.0%
Zagreb	809 268	+ 2.6%
Bratislava	437 726	+ 1.5%
Ljubljana	295 504	+ 5.7%
Sarajevo	274 970	- 11.5%

SOURCE: National statistical offices of Austria, Hungary, Czech Republic, Slovakia, Slovenia, Federal Bureau of Statistics of Bosnia and Herzegovina and CBS



31.1

Average age of mother at first live birth in 2020



32.0

Average age of bride in 2020



34.4

Average age of groom in 20120

SOURCE: CBS; DATA PROCESSED BY: COEESSP, Department of Statistical and Analytical Affairs

MOST FREQUENT NAMES FOR NEWBORNS, 2020

161 Mia

- 2. Lucija (150)
- 3. Nika (134)
- 4. Sara (126)
- 5. Ema (124)

290 Luka



- 2. David (179)
- 3. Jakov (162)
- 4. Petar (153)
- 5. Ivan (145)

SOURCE: CO for General Administration and Property and Legal Affairs

CULTURE AND ENTERTAINMENT

 Due to the COVID-19 disease in 2020, the number of theatregoers decreased by 41.5% compared to 2019.

ATTENDANCE



731 294

Theatres, 2020





1 214 885 Museums, 2018



10 306 275

Libraries, 2020

CINEMAS, 2020





Cinemas

Screens

8 643

048 51

Attenuance

SOURCE: CBS; **DATA PROCESSED BY:** COEESSP, Department of Statistical and Analytical Affairs

CHILDREN'S PLAYGROUNDS AND PARKS, 2020



I A

/ O O
Playgrounds

40 Parks

SOURCE: ZH, subsidiary Zrinjevac

SPORTS, 2020

164 is the total number of sports venues owned by the City of Zagreb



Sports centers

SOURCE: CO for Education, Sport and Youth

Z00, 2020



Individual animals







2020/2016 +0.8%



SOURCE: Zagreb Zoo; DATA PROCESSED BY: COEESSP, Department of Statistical and Analytical

BOTANICAL GARDEN OF THE FACULTY OF SCIENCE



Surface area



SOURCE: Botanical garden Faculty of Science

CITY GARDENS, 2020





Number of users of garden allotments

EDUCATION











Ratio of the number of educators/teachers and children in kindergartens (beginning of 2020/2021)

The ratio of the number of teachers and students in primary schools (beginning of 2020/2021)

The ratio of the number of teachers and students in secondary schools (beginning of 2020/2021)

KINDERGARTENS, 2020/2021



Total number of children

compared to 2019/2020

Out of the total number of children enrolled in kindergartens in 2020/2021, 64% of children up to 5 years of age attended kindergarten

EDUCATIONAL INSTITUTIONS, 2020/2021







Kindergartens

Basic schools

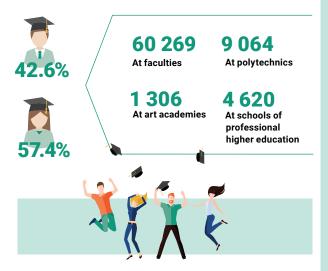
Upper secondary schools

Higher education institutions

PUPILS/STUDENTS - ENROLLED IN '20/'21

Basic schools	61 044
Grammar schools	14 148
Technical and related schools	14 824
Industrial and crafts schools	4 371
Secondary art schools	1 578
Upper secondary schools for students with developmental difficulties	404
Higher education institutions	75 259

STUDENTS — enrolled in 2020/2021



Students enrolled

5 higher education institutions with the highest number of enrolled students (2020/2021)

- 1. Faculty of Economics 6 531
- 2. Faculty of Humanities and Social Sciences 6 148
- 3. Faculty of Law 4 860

Women

- 4. TVZ 4 332
- University of Applied Health Sciences in Zagreb 4 140

Graduates

5 higher education institutions with the highest number of graduates (2020)

- 1. Faculty of Humanities and Social Sciences 1 238
- 2. FER 1 039
- 3. University of Applied Health Sciences in Zagreb 998
- 4. PMF 886
- 5. TVZ 739

ENROLLED IN THE 2020/2021 SCHOOL/ACADEMIC YEAR



SOURCE: CBS; DATA PROCESSED BY: COEESSP, Department of Statistical and Analytical Affairs

ECONOMY

NOMINAL GROSS DOMESTIC PRODUCT, 2018



Zagreb 170 882 kuna GDP per capita



Croatia 92 389 kuna GDP per capita

GROSS VALUE ADDED, 2018



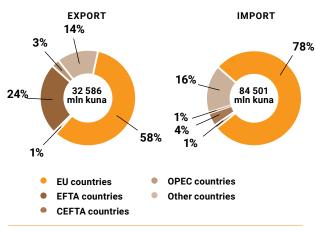
108 546 316 681 mln kuna mln kuna

City of Zagreb

Republic of Croatia

SOURCE: CBS

FOREIGN TRADE IN GOODS, 2020



SOURCE: CBS; DATA PROCESSED BY: COEESSP, Department of Statistical and Analytical Affairs

EXPORT, 2020

32 586 mln kuna

TOP 3 COUNTRIES	
Bosnia and Herzegovina	13.7 %
Slovenia	11.5%
Germany	9.3 %

IMPORT, 2020

84 501 mln kuna

TOP 3 COUNTRIES	
Germany	14.7 %
Slovenia	12.1 %
Hungary	9.1 %

SOURCE: CBS, DATA PROCESSED BY: COEESSP, Department of Statistical and Analytical Affairs

TOURISM, 2020

TOURIST OVERNIGHT STAYS



69.2%

Foreign tourist nights

780.1 thsnd.

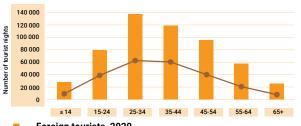




30.8%

Domestic tourist nights

TOURIST OVERNIGHT STAYS ACCORDING TO AGE GROUPS



Foreign tourists, 2020

Domestic tourists, 2020

SOURCE: CBS; DATA PROCESSED BY: COEESSP, Department of Statistical and Analytical Affairs

TOP 3 COUNTRIES WITH MOST OVERNIGHT STAYS, 2020



TOURIST NIGHTS BY ACCOMMODATION ESTABLISHMENTS, 2020

50.1%

7.8%

42.1%

Hotels and similar accommodation

Hostels

Rooms to let, apartments, studio-type suites, summer houses

SOURCE: CBS; DATA PROCESSED BY: COEESSP, Department of Statistical and Analytical Affairs

ACCOMMODATION CAPACITIES, 2020

Hotels

Hostels

SOURCE: CBS

EMPLOYMENT AND UNEMPLOYMENT, STATUS AS OF 31 MARCH 2020



PERSONS IN EMPLOYMENT

Women

Men 219 968

UNEMPLOYED PERSONS

Men

217 678

8 400

Women

8 248

EMPLOYMENT AND UNEMPLOYMENT, STATUS AS OF 31 MARCH 2020

437 646

Persons in employment total

Unemployed persons



EMPLOYED PERSONS BY NATIONAL CLASSIFICATION OF ACTIVITIES (NACE), STATUS AS ON 31 MARCH 2020



Wholesale and retail trade; repair of motor vehicles and motorcycles



45 098

Manufacturing



37 265

Professional, scientific, and technical activities



Public administration and defence; compulsory social security

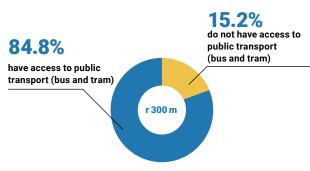



Human health and social work activities

TRANSPORT

 The implementation of epidemiological measures aimed at preventing the spread of COVID-19 in 2020 directly affected the decline in the number of passengers at Franjo Tuđman International Airport by 73.1% compared to 2019.

CITY TRANSPORT, 2020





FUNICULAR

- 1 line
- 0.06 km of track
- 391 transported passengers, in thousands



2870

Number of taxis (status as of 1 July 2021)



341 825

Number of registered passenger cars (31 December 2020)

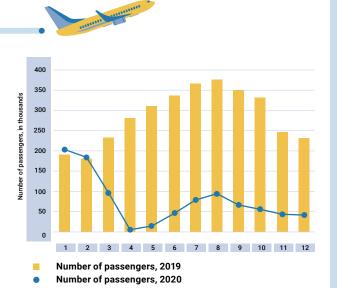


6

Locations of charging stations for electric vehicles in public garages

SOURCE: MUP, CO for Reconstruction, Development, Physical Planning, Construction, Utility Services and Transport, ZH, subsidiary Zagrebparking

NUMBER OF PASSENGERS AT MZLZ, 2019 AND 2020



SOURCE: MZLZ; DATA PROCESSED BY: COEESSP, Department of Statistical and Analytical Affairs

POLITICS AND PUBLIC ADMINISTRATION



CITY OF ZAGREB

Mayor

Tomislav Tomašević. MA in Political Science

Deputy Mayors

Danijela Dolenec, PhD Luka Korlaet, PhD

STRUCTURE OF HUMAN RESOURCES CITY OF ZAGREB (STATUS AS OF 31 DECEMBER 2020)

TOTAL	Women	Men	A B
3 231	2 070	1 161	Have

SOURCE: City Administration General Secretariat

CITY ASSEMBLY OF THE CITY OF ZAGREB1)



President

Joško Klisović

Vice-president

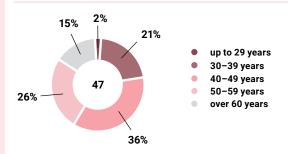
Ivana Kekin Teodor Celakoski Mislav Herman Igor Peternel, PhD

GENDER DISTRIBUTION

36% City Assems., members, female (17) City Assembly

64% City Assemment, male (30) City Assembly

CITY ASSEMBLY MEMBERS BY AGE GROUPS¹⁾



¹⁾ Data with the status as of 30 September 2021

SOURCE: City Assembly General Secretariat

BUDGET EXPENDITURES, 2020



City of Zagreb budget expenditures amounted to





31.7% Education



16.3% Health care



12.2% Services relative to improvements in housing and community



10.7% Economic affairs



9.0% Recreation, culture and religion



8.8% Social protection



8.3% General public services



1.8% Environmental protection



1.2% Public order and security

HISTORY OF ZAGREB

1094

Hungarian King Ladislav establishes the Zagreb Diocese.



1242

Croatian-Hungarian King Bela IV grants the Golden Bull by which Zagreb becomes a Free Royal City.

1355

Mention of the first pharmacy in Zagreb.





1834

Opening of the first permanent theatre in Zagreb.

1827

Oppening of Jägerhorn, the first hotel in Zagreb.



Zagreb, by joining all its settlements, becomes a single administrative unit.

1857

First Population Census (16 657

As lamps put in place (a tradition maintained to the present day).





inhabitants).

1901

First car on the City streets.

1881

First telephone call in Zagreb.



1909

First major trade exhibition takes place -**Economic Convention.**

1910

First electric tram put into service.

1925

Founding of the Zagreb Z00.





35th Eurovision competition takes place.

1987

University Games take place in Zagreb and SRC Jarun is built.





Zagreb becomes the capital city of the independent Republic of Croatia.

1995

Opening of the new building of the NSK.







1607 1557 Foundation of the Jesuit gymnasium with six First mention of

grade levels (the beginning of higher education). Zagreb as the capital of Croatia in written documents.





First coffeehouse in the City of Zagreb.



1669

Croatian-Hungarian King Leopold I grants the right to the Royal Academy to be transformed into a university.

1864

First road and railway bridge (Podsused).



Opening of the Mirogoj Cemetery.



1880

Severe earthquake strikes the City in November.

1877

First electric lighting.

1926

First radio station broadcasting, also the first in this part of Europe.

1928

City bathing resort built on the Sava riverbank.

1929

Establishment of a city statistical office.

the Sava River.

1966

First flower show.

Raging flood

1956

Opening of the International Zagreb Fair across from the Sava River.

Tram lines cross

1964

strikes Zagreb.



2007

Opening of the Homeland Bridge.

2009

Opening of Arena Zagreb.

2014

New building of Zagreb Academy of Music opened.

2017

Opening of the new International

2020

5.5 magnitude earthquake, 22 March 2020



SELECTED PUBLICATIONS OF THE COEESSP— DEPARTMENT OF STATISTICAL AND ANALYTICAL AFFAIRS



First releases in the fields of Earnings, Employment and unemployment, Tourism, Construction, Service activities, Transport, Vital statistics, Retail trade and Nacional accounts, and first releases to the effects of COVID-19 on socio-economic indicators in the City of Zagreb.



Statistical Yearbook of the City of Zagreb – basic annual statistical publication that presents data in the fields of social and economic activities as well as geographical, meteorological and general data on the City of Zagreb.



Urban indicators of the City of Zagreb and European cities provide useful analyses and methodologically harmonised data on life in individual Croatian cities and European capitals, with focus on the City of Zagreb.



Statistical Atlas of City Districts of the City of Zagreb - provides up-to-date data on city districts in the form of interactive indicators, charts and maps. Available on the website of the City of Zagreb.

More information available on website:



